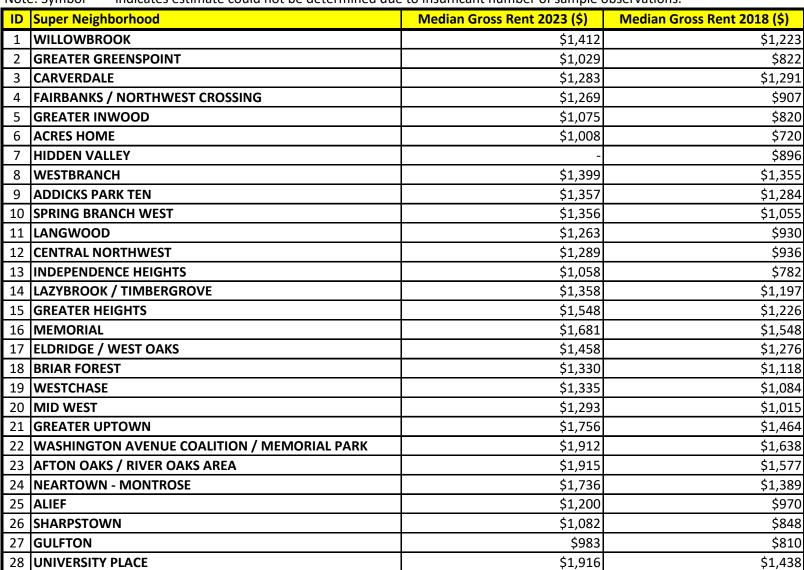
## **MEDIAN GROSS RENT (\$)**

Source: 2019-2023 ACS 5-Year Estimate (Released in December 2024)

US Census Bureau

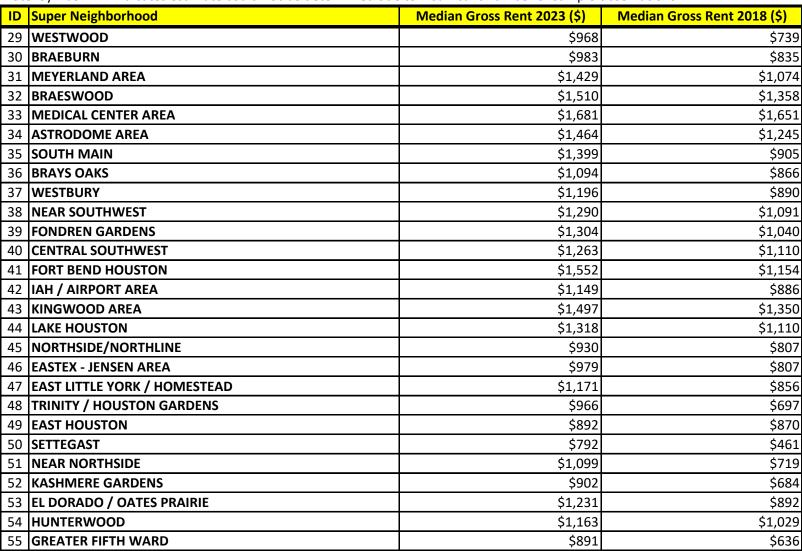




## **MEDIAN GROSS RENT (\$)**

Source: 2019-2023 ACS 5-Year Estimate (Released in December 2024)

US Census Bureau

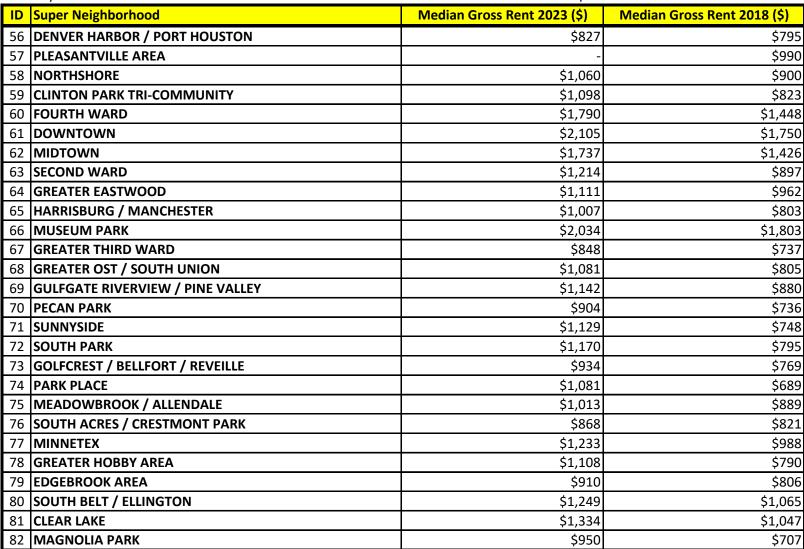




## **MEDIAN GROSS RENT (\$)**

Source: 2019-2023 ACS 5-Year Estimate (Released in December 2024)

US Census Bureau





# **MEDIAN GROSS RENT (\$)**

Source: 2019-2023 ACS 5-Year Estimate (Released in December 2024)

US Census Bureau

ID	Super Neighborhood	Median Gross Rent 2023 (\$)	Median Gross Rent 2018 (\$)
83	MACGREGOR	\$1,306	\$1,203
84	SPRING BRANCH NORTH	\$1,392	\$1,060
85	SPRING BRANCH CENTRAL	\$1,208	\$895
86	SPRING BRANCH EAST	\$1,284	\$972
87	GREENWAY / UPPER KIRBY AREA	\$1,889	\$1,598
88	LAWNDALE / WAYSIDE	\$955	\$748

